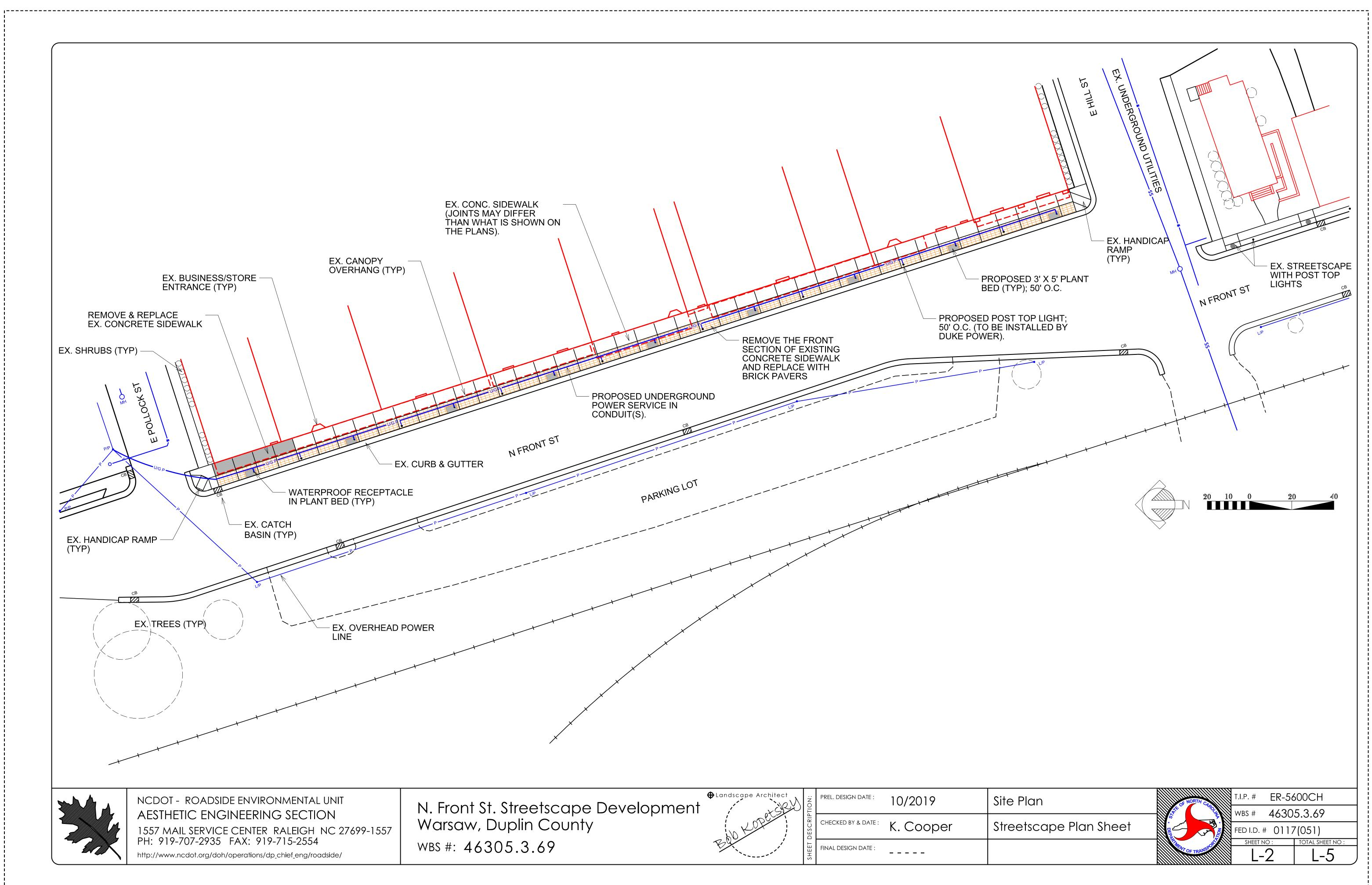


QTY	UNIT	KEY	BOTANICAL NAME	COMMON NAME	FURNISH
			Shrubs		
5	еа	IG	llex glabra 'Gem Box'	Gem Box® Inkberry Holly	15-18"; #3 Cont.
			Grasses/Groundcovers/Perennials		
55 16 8	еа еа еа		Echinacea purpurea 'PAS702918' Rudbeckia fulgida var. sullivantii 'Goldsturm' Sporobolus heterolepis 'Tara'	PowWow [®] White Coneflower Goldsturm Black-Eyed Susan Dwarf Prairie Dropseed	6-12"; #1 Cont. 6-12"; #1 Cont. 6-12"; #1 Cont.
			Other Vegetation Costs		
2 5 2100 25 100 7 1	cy m/g sf sy LF cy LS		Mulch after Planting Water after Planting Brick Pavers 4" Concrete Sidewalk Steel Brick Edging Topsoil Demolition		
			m/g - 1,000 gallons		
			LOCATION: N. Front St. in V	Varsaw	

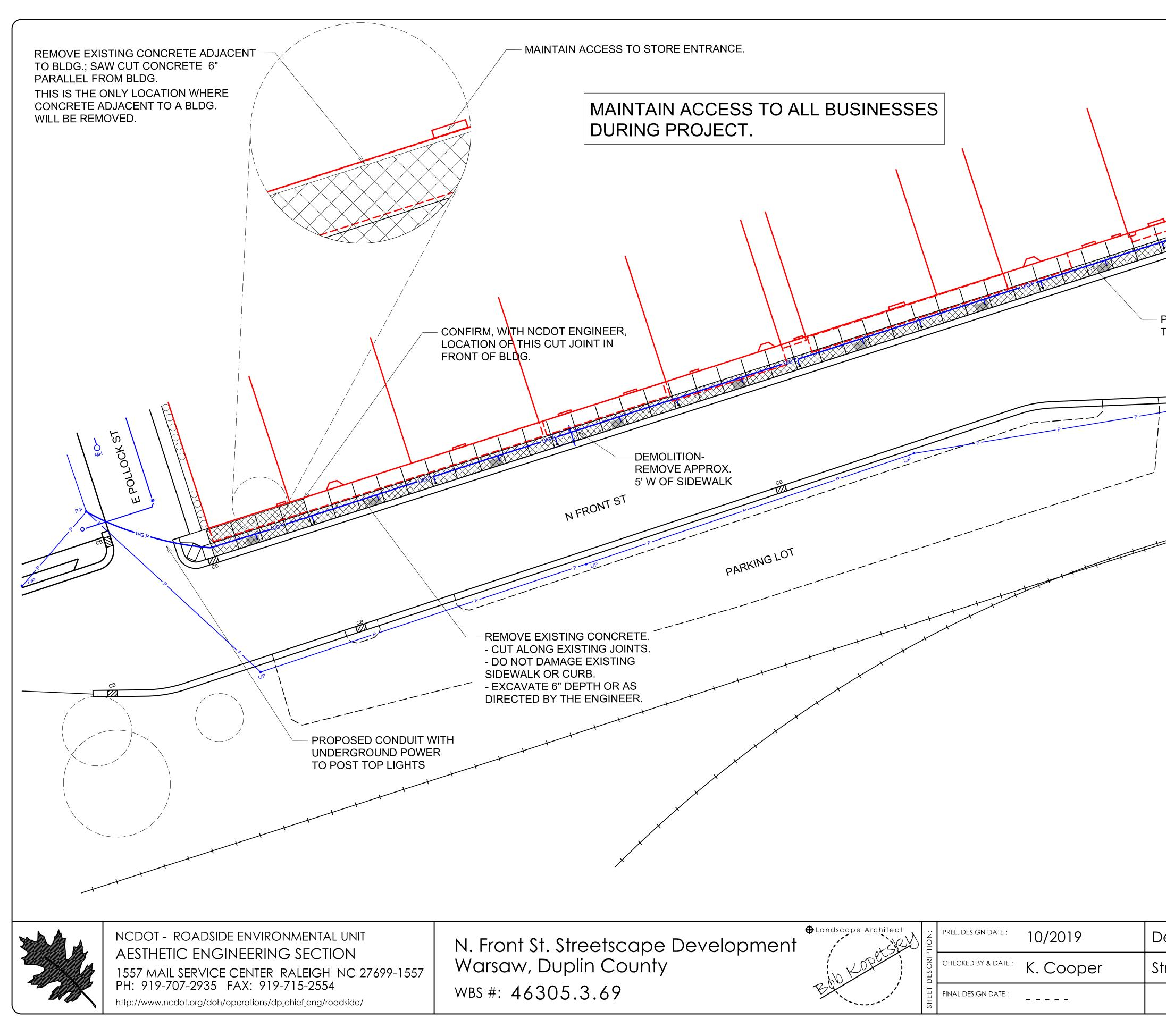
	TYPE of WORK: Enhancement
FION	COUNTY: Duplin

۱_____

	T.I.P. #	STATE PROJECT W.B.S. #	SHEET #	SHEET # TOTAL
VEE.	ER-5600CH	46305.3.69	L1	5
1	FED. PROJ. #	DESCRIPTION		DIVISION
	0117(051)	Enhanceme	ent	3
	CON	Ventional symb	OLS	
		ne		
	Exist. Right of W	ay Line Marker		
	Prop. Right of Wa (By Others)	ay Line Marker	_	
An and a start and a start and a start	Prop Right of Wa	ay Line Marker		
	By Contract) Exist. Control of A	Access Line		
TON TYRRELL	Prop. Control of A	Access Line	<u> (c) </u>	
	Easement Line	— E —		<u>е</u>
the stranger 1	Exist. Fence	······		
MA NA	Prop. Woven Wire	· Fence	-0) 0 -
C E C	Exist. Road	==	====	
1				 TT
Ċ	Survey Line	ality		
	Bridge	====		
		·····		
	Woods	# ¢} # ¢	ි or or _	
	-	Pole	- O -	
	Tower Pole and I	∠ine•		
	Prop. Power Pole		— —	
		$\operatorname{ine} \longrightarrow$		→ ss —
	Gas Line	······		— I
NOTES			(177	
As Shown	INI	DEX OF L SHEETS:		
	L 1.0 - Title She	eet		
	L 2.0 - Site Plan			
	L 3.0 - Demolit L 4.0 - Hardsco			
1' O.C.	L 5.0 - Planting	•		
16" O.C. 1.5' O.C.				
Depth of 4"				
	PREPARED BY:	B. Kopetsky DATE	: 10/2	019
		REVISIONS		
1	DATE	DESCRIPTIC	<u>л</u> оп	
	2014 Americ	an Standard for Nur	sery St	ock
4		T STANDARD SPECIFI	•	
		ARED IN THE OFFICE OF		
1		ROADSIDE ENVIRONMEN HETIC ENGINEERING SEC		
	15	57 MAIL SERVICE CENTE	R	
<u> </u>	RALEIG	H NC 27699 919-70	7-2920	/



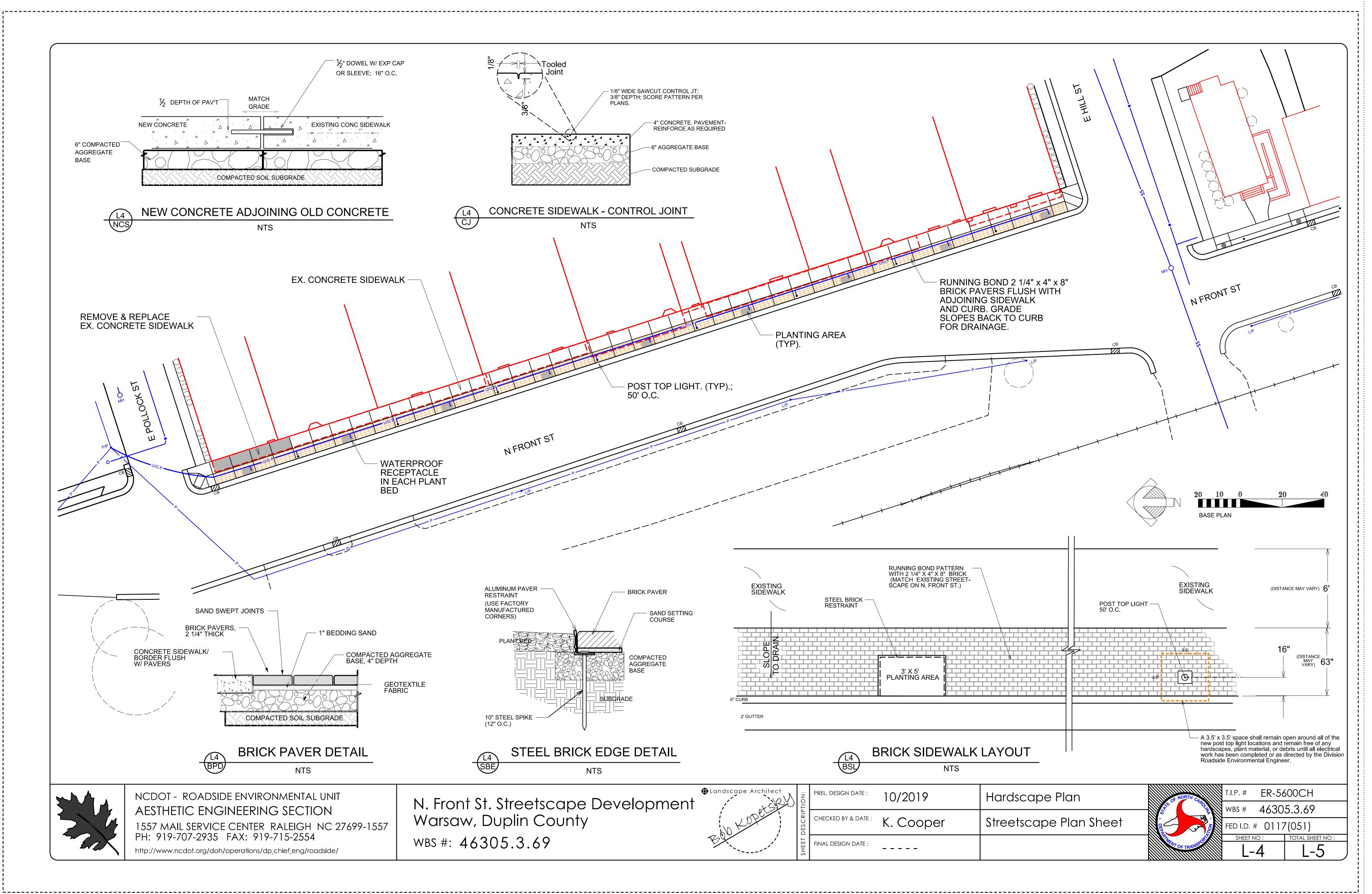
		-	
ite Plan	OF NORTH CA	т.I.Р. # ER-56	500CH
		WBS # 4630	5.3.69
treetscape Plan Sheet		fed I.d. # 0117	7(051)
		Sheet no :	TOTAL SHEET NO :
	OF TRANSP	L-2	L-5



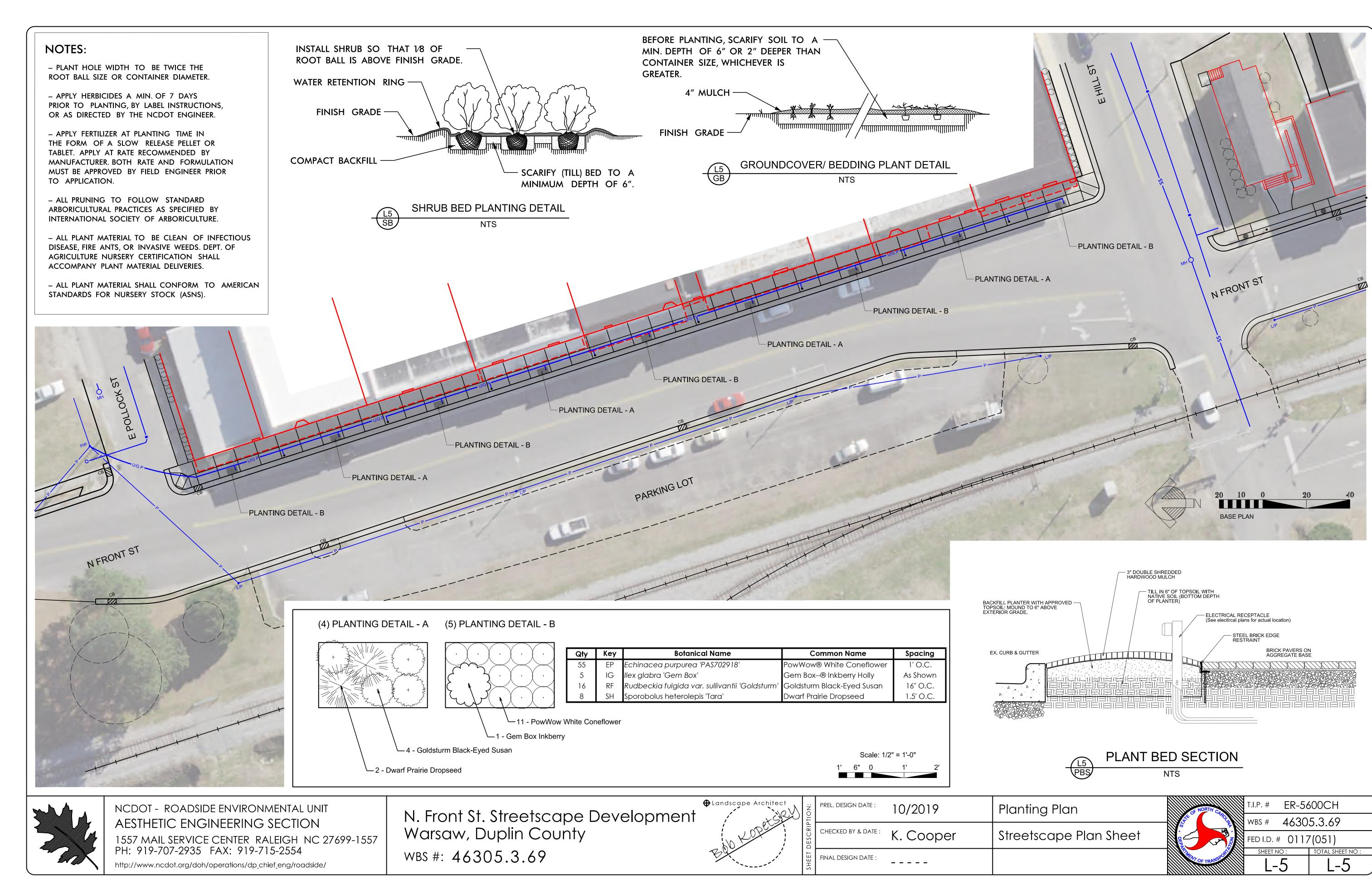
REMOVE EXISTING CONCRETE ADJACENT TO BLDG.; SAW CUT CONCRETE 6" PARALLEL FROM BLDG.	MAINTAIN ACCESS TO STORE ENTRANCE.	5	
THIS IS THE ONLY LOCATION WHERE CONCRETE ADJACENT TO A BLDG. WILL BE REMOVED.	MAINTAIN ACCESS TO ALL BUSINESSES DURING PROJECT.		
	CONFIRM, WITH NCDOT ENGINEER,	PROPOSED UNDERGE TO POST TOP LIGHTS	
	LOCATION OF THIS CUT JOINT IN FRONT OF BLDG.		CB SA LP
	DEMOLITION- REMOVE APPROX. 5' W OF SIDEWALK		
	N FRONT ST		
	PARKING LOT	internet to the second se	
	REMOVE EXISTING CONCRETE.		
	- CUT ALONG EXISTING JOINTS. - DO NOT DAMAGE EXISTING SIDEWALK OR CURB. - EXCAVATE 6" DEPTH OR AS		
	DIRECTED BY THE ENGINEER.		
PROPOSED CONDUIT WI UNDERGROUND POWER TO POST TOP LIGHTS			

Streetscape Plan Sheet

.I.P. # ER-56	00CH
VBS # 46305	5.3.69
ed I.d. # 0117	(051)
Sheet NO :	TOTAL SHEET NO :
L-3	L-5 ,



••••••



	× +	(+)	Qty	Key	Botanical Name	Common Name	Spacing
\checkmark	$\langle \rangle \prec \langle$	\succ	55	EP	Echinacea purpurea 'PAS702918'	PowWow® White Coneflower	1' O.C.
- -) +)	(+)	5	IG	llex glabra 'Gem Box'	Gem Box® Inkberry Holly	As Shown
5>-	$\langle \rangle \prec \langle$	\succ	16	RF	Rudbeckia fulgida var. sullivantii 'Goldsturm'	Goldsturm Black-Eyed Susan	16" O.C.
$\mathcal{Y}(\mathbf{n})$		(+)	8	SH	Sporobolus heterolepis 'Tara'	Dwarf Prairie Dropseed	1.5' O.C.

nt	⊕Landscape Architect	: NOIT	REL. DESIGN DATE :	10/2019	Planting Plan	SE OF NORTH CARD		600CH)5.3.69
	EOD KOPECS	DESCRIP	CHECKED BY & DATE :	K. Cooper	Streetscape Plan Sheet		FED I.D. # 011	
	BUE	SHEET I	inal design date :			OF TRANSPORT	SHEET NO : L-5	TOTAL SHEET NO :